







Utilizing Artificial Intelligence and IoT Smart Precision Agriculture ASEAN countries

2 ZERO HUNGER



Amabelle I James Leslie

Mentor: Dr Michael Siek

**BINUS UNIVERSITY INTERNATIONAL** 



Pak Budi came from a traditional home in the villages in Java facing food insecurity.

In Indonesia, nearly 23 million struggles to meet dietary requirements. (source: wfp.org)



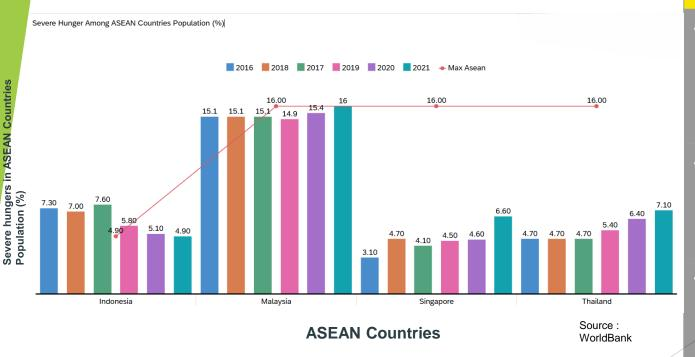
His children were impacted by the lack of food security causing 30 % of children population under 5 years old in the country were stunted. (source: wfp.org)



His attempts to improve food security became difficult as his village most often experienced severe flooding. Crop productivity are low.

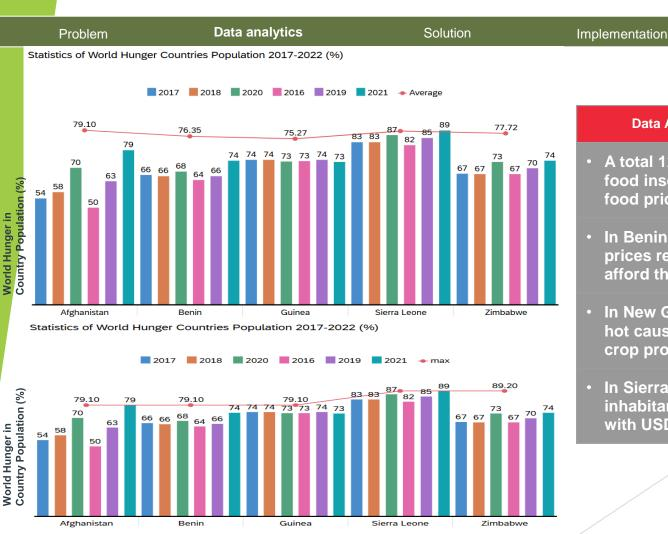
Other ASEAN regions faced similar cases of food insecurity which contributes to world hunger cases.

Problem Data analytics Solution Implementation Conclusion



#### Data Analysis of Severe Hunger Among ASEAN Countries

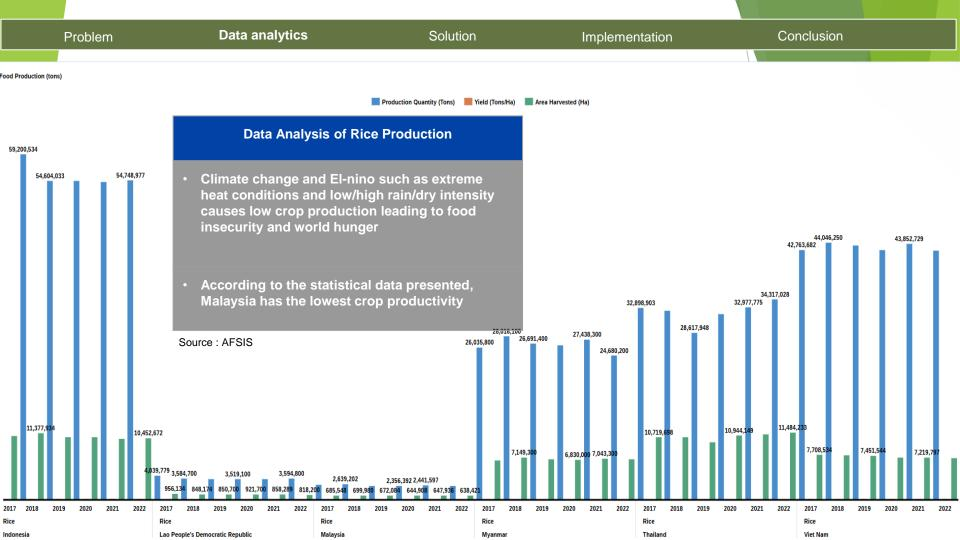
- A 2020 World Bank study found that 6.2 million people in Thailand, or 9% of the country's total population, lack adequate nutrition
  - Among ASEAN countries
    Malaysia has the highest
    percentage of hunger trend
    with 15.10% in 2016 and 16
    %
- Financial Constraints and high living cause allows Singapore to face World Hunger percentage of 4.50% of their whole population

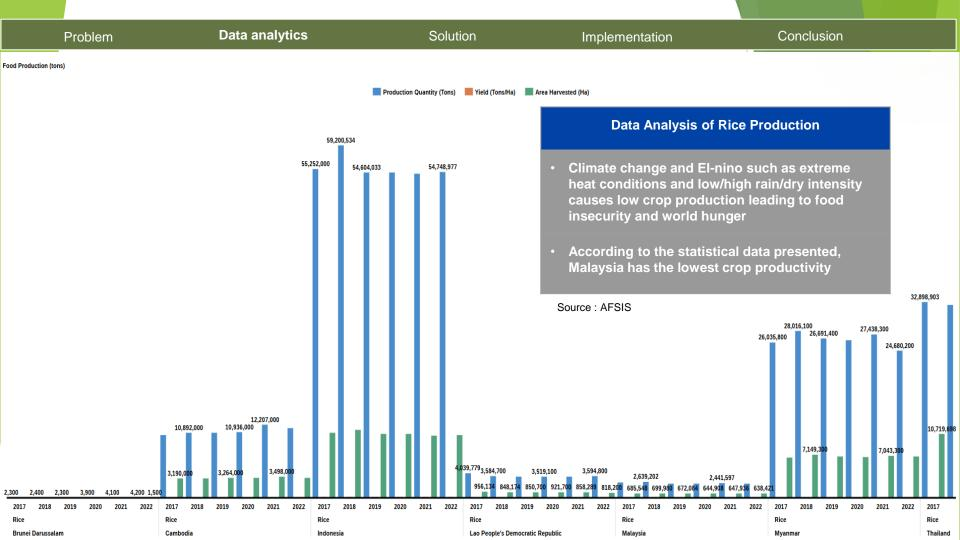


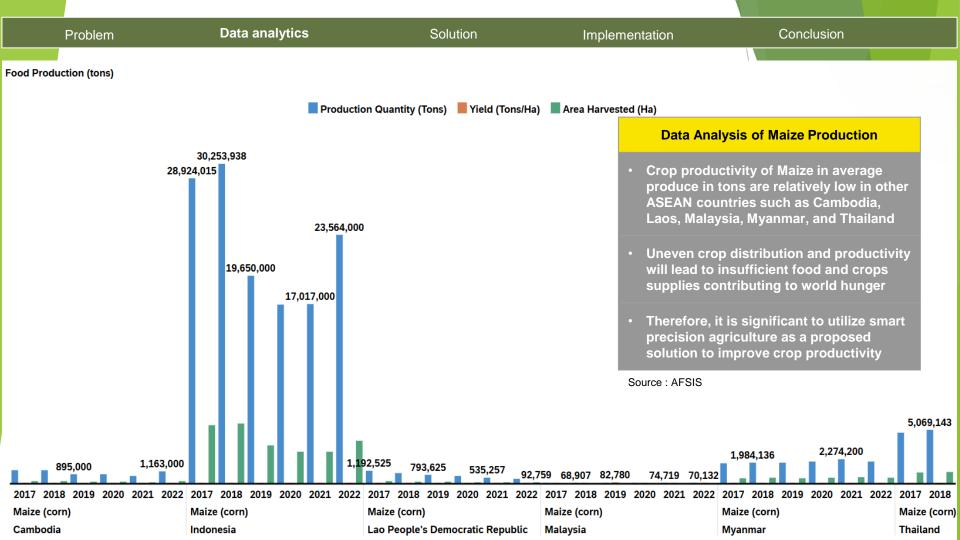
### **Data Analysis of Severe World Hunger**

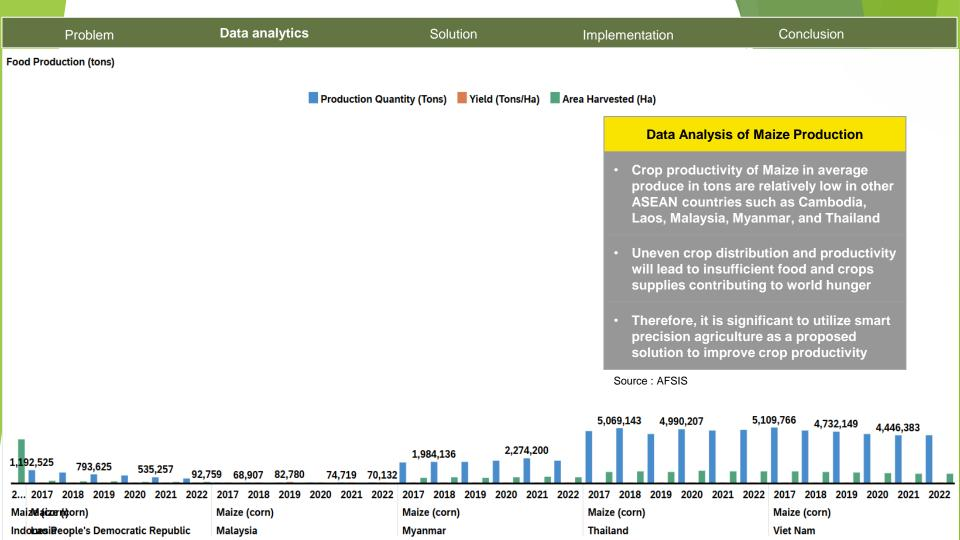
Conclusion

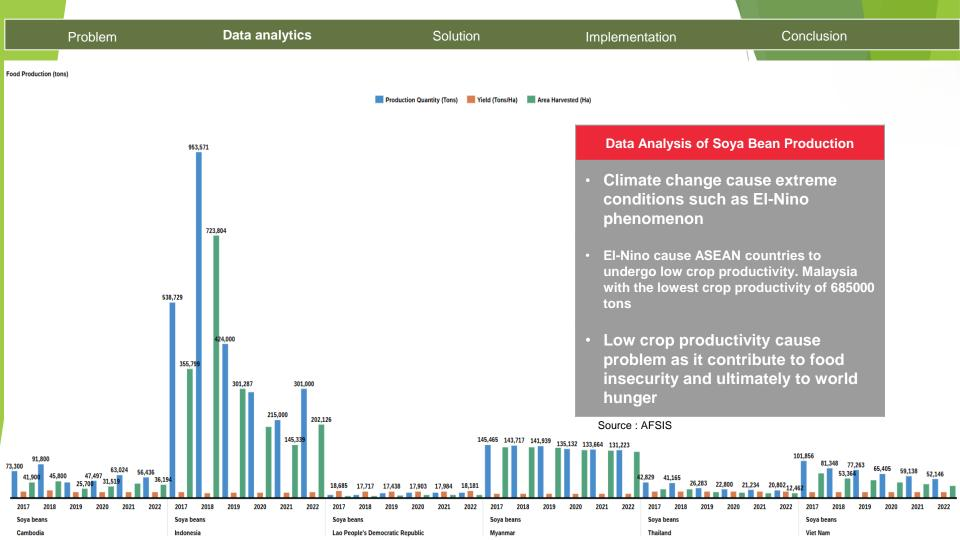
- A total 12.4 million Afghans have acute food insecurity due to an increase of food prices
- In Benin, farmland are small while food prices remained high. Many are unable to afford the crops
- In New Guinea, the weather are relatively hot causing little to no rainfall. Therefore, crop productivity and quality are low
- In Sierra Leone, More than 50% of inhabitants live below the poverty line with USD 1.25 a day





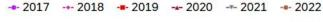


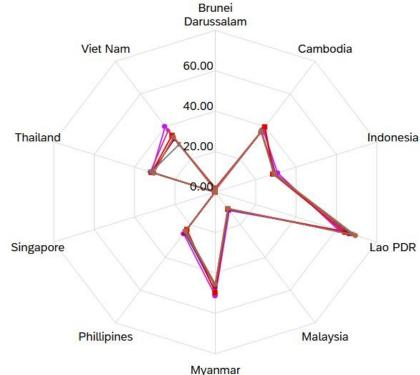






Agriculture Employment per Country Name, 2017-2022 (%)



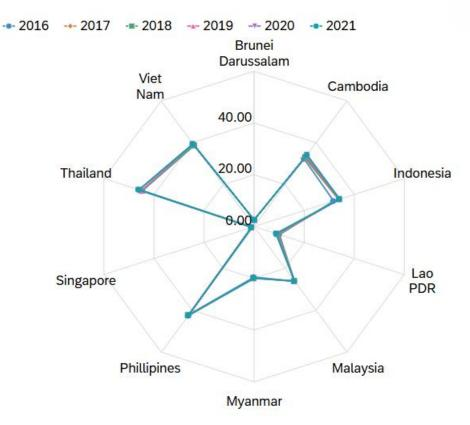


### **Data Analysis of Agriculture Employment**

- Despite Laos pdr is predominantly an agriculture nation with 75% of the country population, Lao PDR still experienced low crop productivity due to Elnino phenomenon and the inability and lack of knowledge of farmers to manage farms
- Myanmar experienced a decreasing trend in the year 2017-2022 with a value up to 37% decreasing to 25 %
- Vietnam experienced a high fluctuation rate on agriculture from a value of 40 % population to a value of close to 20% due to drought and saltwater intrusions

Source: World Bank

### Agriculture Land Use ASEAN Countries per Country Name , 2016-2021 (%)

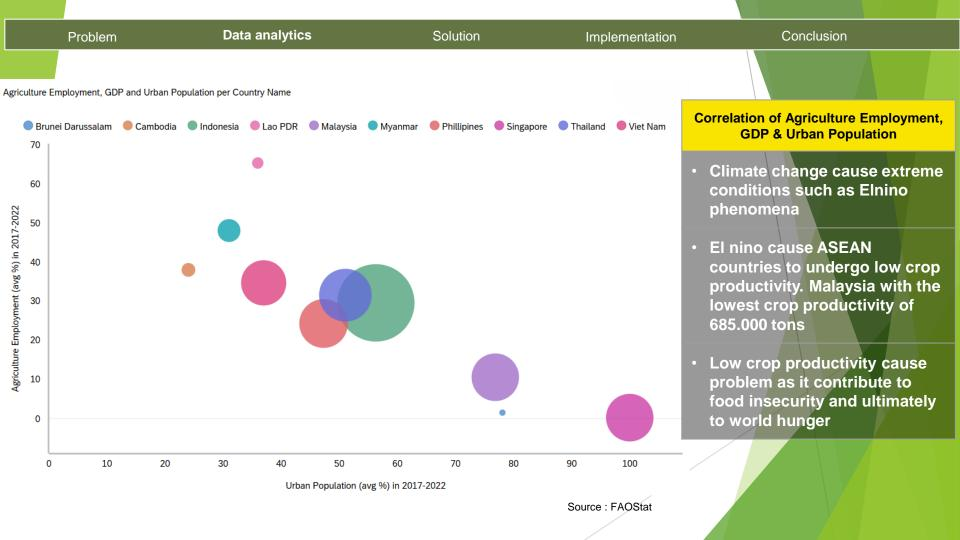


#### **Data Analysis of Agriculture Land Use**

Conclusion

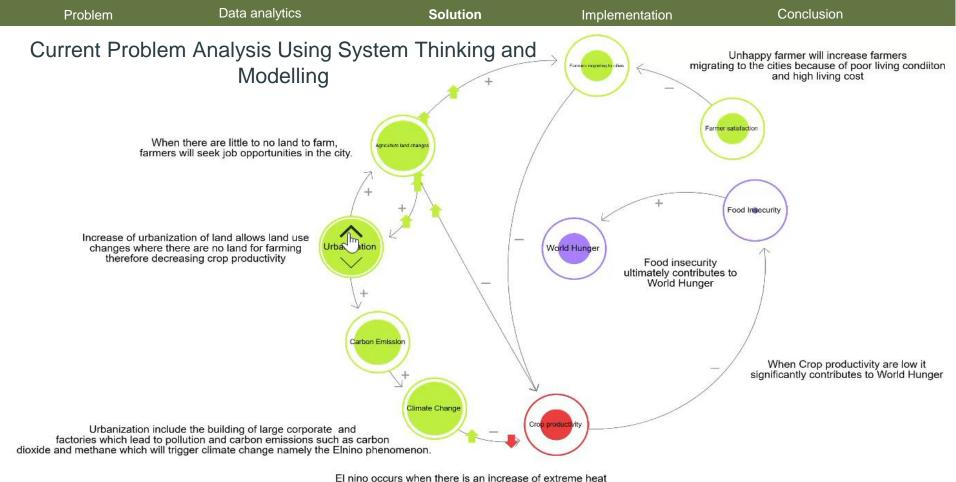
- Agriculture land use changes have been severely happening in Indonesia due to massive industrial and housing developments
- Thailand has the highest agriculture land use up to 40 % of their land due to GDP growth, Despite this, overall, ASEAN countries agriculture land lies below 50%
- Therefore, with a low agriculture land use, it imposes a threat to food insecurity and crop productivity leading to food insecurity and world hunger

Source: World Bank



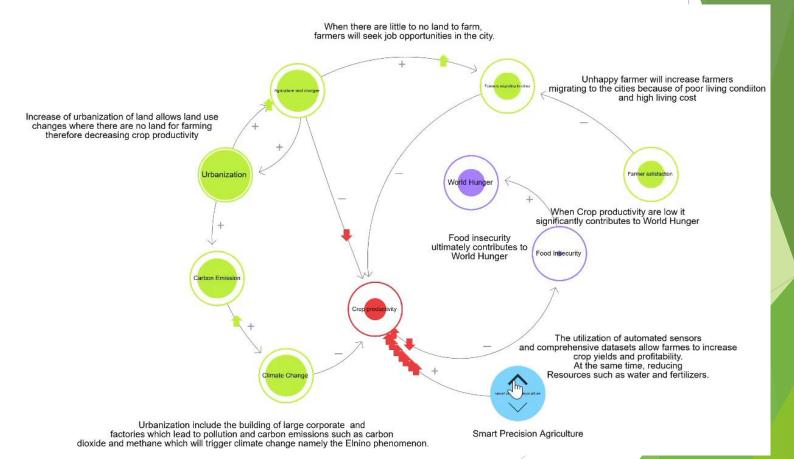


- Based on the tree map shown, ASEAN regions experienced an increase of urbanization percentage, allowing factories and corporates to take over potentially causing a threat to food insecurity
- The statistics poses a threat and increase World Hunger as the increase of urbanization allows the decrease of crop productivity as there are little to no land for farming

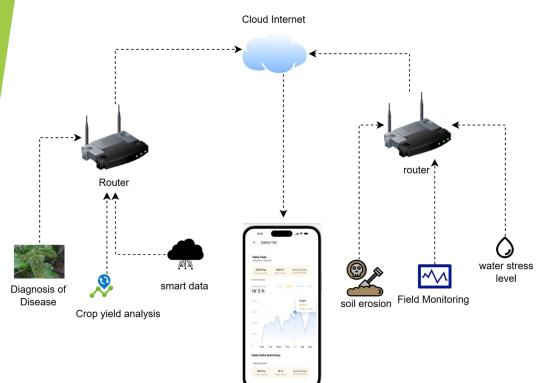


causing global warming contributing in the decrease crop productivity,

### Finding Solutions with System Thinking Model Simulation



### **Agrigrow with Advanced Technologies**



Agrigrow Application

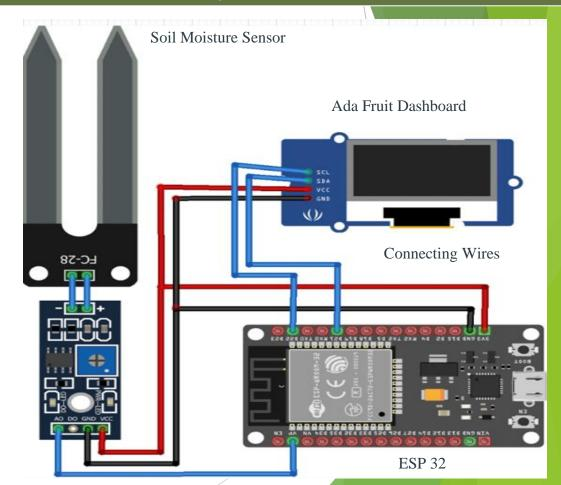
### **Agrigrow Technologies**

- Cloud Computing
- Al and Machine Learning
- Big Data Analytics
- IoT Sensor Networks
- Crop Models
- Water Resources Management
- Real Time Monitoring
- Decision Support System


### IoT System Configuration

### **IoT Components**

- ESP32 Microcontroller
- Ada Fruit Dashboard
- Soil Moisture Sensor
- Temperature Sensor
- Humidity Sensor
- Water Level Sensor
- Weather Sensor
- Irrigation Pump and Valve Actuator
- Sprinkler & Spray Actuator
- Water Gate Actuator



### **Set Up Farm**



Al Integration



### **Set and Goals Preferences**



### **Agrigrow Features & Benefits**

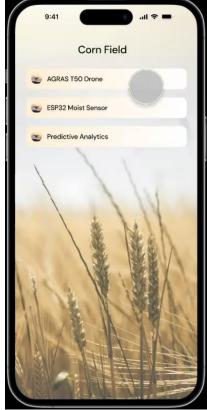
- Personalized farm enhancing crop yield production
- Implementation of Al Integration allowing automated farm handling
- Farm goals are focused easier to achieve

Agrigrow successfully reduce unhappy farmers allowing for easier farm management & decision making

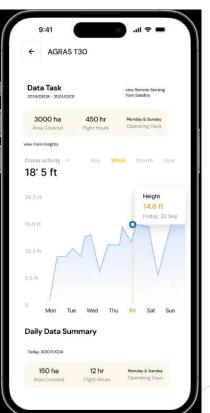
# **Crop Growth Monitoring**



# IoT and Drone Surveying and Monitoring



## Remote Sensing From Satellite



#### Agrigrow Features & Benefits

- Crop growth monitoring allows a real-time data visualization of crops
- Supported by Machine learning algorithims such as Regression, Clustering, Classification. (crop production, detect different areas within satellite, monitor crop growth phases)
- Supported by Deep Learning Algorithms: Regression (LSTM). Clustering (Kohenen Map), Classification (CNN)

Agrigrow successfully reduce World Hunger by increasing crop productivity and quality of crops

# Predictive Analytics



#### **Agrigrow Features & Benefits**

- Predictive Analytics allows to measure crop productivity, water requirement predictions, crop yield prediction
- Data Analytics are formed based on Artificial Intelligence and Machine Learning solutions
- Increase satisfaction of Farmers due to a reliable predictive crop insights

Agrigrow successfully reduce World Hunger by providing a sustainable and controlled solution through predictive analytics.

### **Agrigrow Business Model And Sustainability**

### • Subsidy support from government Farmers

- Agriculture Experts
- Agriculture startup and company
- Private Company

#### **Key Activities**

- App development and maintenance
- · Design and programing App
- Tool maintenace

#### **Key Resources**

- Technology infrastructure
- Skilled development team
- Human Resources

#### **Value Proposition**

- Provides an easy access Information about agriculture
- Agrigrow makes an availability input for farmers
- · Give high quality tools to monitor their farms
- Provide an AI to help monitoring their farm whenever the farmer is busy or not available

#### **Customer Relationships**

- Personalized support
- Direct and honest feedback
- Services

- Mobile app stores
- Door to Door sales
- Digital Marketing

#### **Customer Segments**

- Farmers
- Company
- Government Agencies
- Research institution

#### **Cost Structure**

- Development and maintenance
- Marketing and customer acquisition
- Employees
- App design
- Building
- · Contract partner costs

#### **Revenue Streams**

- Private consultation
- Partnerships
- workshop
- village development

- Supply Chain Management.
- Profit Sharing
- Investment from Venture Capital.

### **Implementation Plan**

### Year 1

- Interview farmers in ASEAN region to identify problem
- Determine user requirements
- Develop system design and architecture
- Create user interface (low Fidelity and high Fidelity for Agrigrow Application
- Collect required data
- Construct Agrigrow prototype
- Analyze satellite data from European Space Agency

### Year 2

- Code of the Agrigrow application
- Develop front end and back end services
- Build Al and machine learning models
- Integrate the newly acquired data from drone and satellite imageries
- Develop water and crop models
- Test User Acceptance

### Year 3


- Partnership profit sharing with large corporates
- Partnership with government to provide subsidiary support to farmers in obtaining drones
- Integration of supply chain management business model


### Year 4


- Send agents to promote application to farmers in minor regions
- Implement marketing strategies to increase awareness of application
- Implementation of application within ASEAN region



### **Agrigrow Solutions Aligned ASEAN Blueprints and SDG**







ASEAN's socio-economic progress in these two and a half decades is heralded by remarkable human and sustainable development.

The Goal of ASEAN Economic Community Blueprint is to create a highly integrated and cohesive economy in Southeast Asia that is competitive, innovative, and resilient, while promoting equitable economic development and global engagement.

Problem	Data analytics	Solution	Implementation	Conclusion
Identified Problems	Data Analytics and Insights (ASEAN Country)	Solutions	Recommendation	
Low Crop Productivity has always been the problem because of climate change weather and el nino phenomenal	Malaysia has the lowest crop productivity in ASEAN countries with the percentage of 15% of all crop types such as padi, maize and , soya beans because of el nino and climate change	Increase crop production by implementing smart agriculture to increase crop productivity and weather API to monitor any incoming weather	Create a mobile apps that farm monitor weather updates, acce- crop growth visualization, and	ss to drone monitoring,
Based on the 2023 GHI scores levels of Hunger have primarily impact African regions.	In Sierra Leone, More than 50% of inhabitants live below the poverty line with USD 1.25 a day. The country is facing inflation and the devaluation of its local currency.	Increase crop production by implementation of predictive analytics & AI integrations supporting optimal crop growth condition increasing food supply and quality and reducing food insecurity.	Educate farmers on how to use AI-driven tools, precision agriculture techniques, and weather monitoring systems effectively to empower farmers to maximize the potential of these technologies and ensure better crop production.	
Stunted children due to lack of food security	30 % of children population under 5 years old in the country were stunted.	Provide nutritious food source through optimal agriculture conditions supported by crop growth monitoring features, AI Integration features.	Implement a crop growth monallows real time visualization of Machine learning algorithms so Clustering, Classification.	of crops Implement a

Problem Data analytics Solution Implementation Conclusion

### References

[1] Index, G. H. (2023). Tajikistan. Retrieved from https://www.globalhungerindex.org/tajikistan.html

World Hunger Facts & Statistics. (2024). Retrieved from <a href="https://www.actionagainsthunger.org/the-hunger-crisis/world-hunger-facts/">https://www.actionagainsthunger.org/the-hunger-crisis/world-hunger-facts/</a>

[2] Hunger - Facts & Figures. (n.d.). Retrieved from <a href="https://www.welthungerhilfe.org/hunger">https://www.welthungerhilfe.org/hunger</a>

Employment in agriculture (% of total employment) (modeled ILO estimate) - Indonesia, Myanmar, Brunei Darussalam, Cambodia,

Malaysia. (n.d.). Retrieved from https://data.worldbank.org/indicator/SL.AGR.EMPL.ZS?contextual=ag-employment-by-

gender&end=2022&locations=ID-MM-BN-KH-MY&name\_desc=false&start=1991&view=chart

Agricultural land (% of land area) - Indonesia, Myanmar, Brunei Darussalam, Cambodia, Malaysia, Philippines, Singapore, Thailand, Viet

Nam. (n.d.). Retrieved from https://data.worldbank.org/indicator/AG.LND.AGRI.ZS?end=2021&locations=ID-MM-BN-KH-MY-PH-SG-TH-

VN&start=2008&view=chart

[3] Urban population (% of total population) - Indonesia, Myanmar, Brunei Darussalam, Cambodia, Malaysia, Philippines, Singapore,

Thailand, Viet Nam. (n.d.). Retrieved from https://data.worldbank.org/indicator/SP.URB.TOTL.IN.ZS?end=2022&locations=ID-MM-BN-KH-

MY-PH-SG-TH-VN&start=2022&vi

### References

[4] Prevalence of moderate or severe food insecurity in the population (%) - Myanmar, Cambodia, Malaysia. (n.d.). Retrieved from <a href="https://data.worldbank.org/indicator/SN.ITK.MSFI.ZS?end=2021&locations=MM-KH-MY&name\_desc=false&start=2018">https://data.worldbank.org/indicator/SN.ITK.MSFI.ZS?end=2021&locations=MM-KH-MY&name\_desc=false&start=2018</a>

[5] FAOSTAT (N.d.). Retrieved from <a href="https://www.fao.org/faostat/en/#data/QCL">https://www.fao.org/faostat/en/#data/QCL</a>

Brainstorm Figjam Link:

<u>Data Science smart precision agriculture – FigJam (figma.com)</u>

[6] Ma, J., Chen, Y., Hao, X., Cui, B., & Yang, J. (2024). Study on Real-Time Water Demand Prediction of Winter Wheat–Summer Corn Based on Convolutional Neural Network–Informer Combined Modeling. *Sustainability*, *16*(9), 3699.

Djavan De Clercq University of Oxford Adam Mahdi University of Oxford, Oxford, D. D. C. O., Oxford, U. O. and Oxford, A. M. O. Djavan

De Clercq University of Oxford Adam Mahdi University of Oxford, Oxford, D. D. C. U. of, Oxford, U. of, & Oxford, A. M. U. of. (n.d.).

Retrieved from <a href="https://arxiv.org/html/2403.07967v1">https://arxiv.org/html/2403.07967v1</a>

[7] Soil Monitoring. (2022). Retrieved from <a href="https://www.farmdeck.com/feature/soil-monitoring/">https://www.farmdeck.com/feature/soil-monitoring/</a>

FunSoft, S. (2021, May 14). AGROTECH MANAGEMENT IN THE DIGITAL ERA AND ITS RELATIONSHIP WITH THE SUSTAINABILITY

GOALS - Blog SWA - UC3M. https://blogswa.sel.inf.uc3m.es/?p=8029

Indonesia: World Food Programme. (n.d.). Retrieved from https://www.wfp.org/countries/indonesia